

Project Name:

SSO SSDP Project Fact Sheet



SSO Project Number: S_OR_MF_NB01_M_01_B

Mellwood System Improvements and PS Eliminations 1

- Mellwood PS & Force Main

Modeled Area: ORFM

Branch or SSO ID: NB01

<u>Project Type:</u> Pump Station & Pipe Upgrades

Receiving Stream: Muddy Fork Beargrass Creek

Project Description: This alternative includes a total pump station upgrade at Mellwood PS

to 3.5 MGD and replace approximately 1,240 LF of 6" of force main with 15". PS needs to be flood-proofed due to its proximity to the Ohio River.

Reason for Overflow: Pump station capacity & system capacity

Design Parameters / Assumptions: This solution is based on a 2.25 inch cloudburst rain event

Project Constraints:

<u>Capital Projects:</u> F06298 ~ Canoe Pump Station Elimination - Under Design; 2005 ~ Jarvis

Pump Station upgrades - Completed

Estimated Capital Cost (2008

dollars):

\$2,168,000

Weighted Benefit/Cost Ratio

(Present Worth):

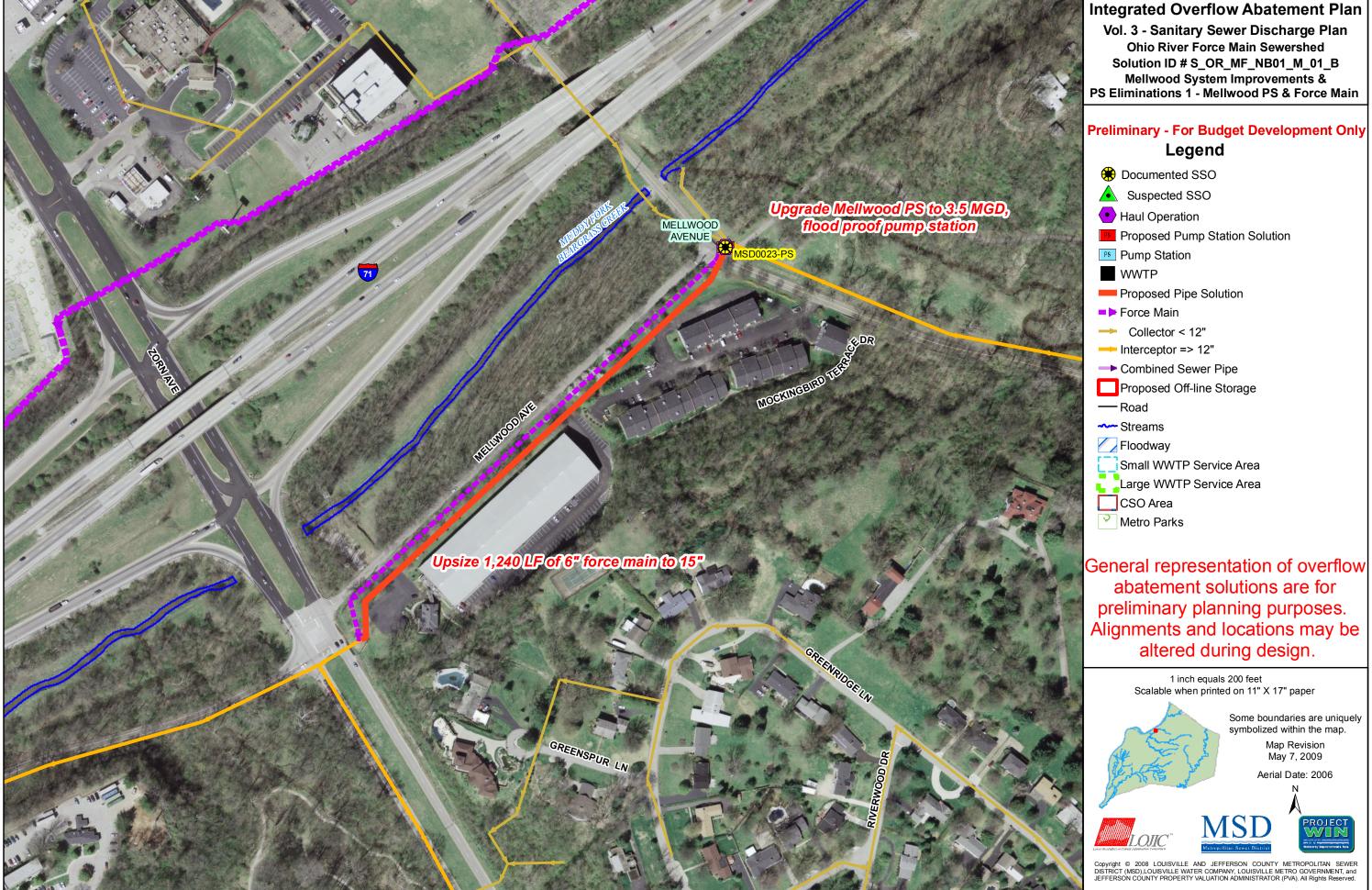
26.97

Report As of: 8/7/2009 Page 1 of 2

Overflow Points Addressed:

<u>SSO</u>	SSO Name	<u>Service Area</u>	Overflow Type	<u>Discharge To</u>	Average Overflow / Incident (gallons)
	501 Mockingbird Valley				
24472	Road	Morris Forman	Manhole	Stream	MOP-no data
	Brownsboro Road at				
26752	Mockingbird Valley #1	Morris Forman	Manhole	Ditch	25
	Brownsboro Road at				
41374	Mockingbird Valley #2	Morris Forman	Manhole	Ditch	100
41416	3202 Brownsboro Road	Morris Forman	Manhole	Ditch	Suspected-no data
	3733 Canoe Lane (Wet				
24152-W	Well for Canoe Ln PS)	Morris Forman	Constructed	Stream	60,750
MSD0007-PS	Mockingbird Valley	Morris Forman	Constructed	Ditch	10,840
MSD0010-PS	Winton	Morris Forman	Constructed	Catch Basin	45
MSD0023-PS	Mellwood Avenue	Morris Forman	Constructed	Stream	287,472
MSD0024-PS	Canoe Lane	Morris Forman	Lift Station	Ditch	15,769

Report As of: 8/7/2009 Page 2 of 2





Project Name:

SSO SSDP Project Fact Sheet



SSO Project Number: S_OR_MF_NB01_M_01_B

Mellwood System Improvements and PS Eliminations 2

- Winton Ave PS / Mockingbird Valley PS Eliminations

Modeled Area: ORFM

Branch or SSO ID: NB01

Project Type: Pipe Upgrades & Diversion

Receiving Stream: Muddy Fork Beargrass Creek

Project Description: This alternative includes the replacement of approximately 1,890 LF of

8" gravity sewer flowing into Mockingbird Valley PS. Installation of 400

LF of 8" pipe for Winton Diversion and 2,200 LF of 15" pipe for

Mockingbird Diversion. 300 LF of the sewer is tunneled. Winton and

Mockingbird Valley PS will be eliminated.

Reason for Overflow: Pump station capacity & system capacity

Design Parameters / Assumptions: This solution is based on a 2.25 inch cloudburst rain event

Project Constraints: None

<u>Capital Projects:</u> F06298 ~ Canoe Pump Station Elimination - Under Design; 2005 ~ Jarvis

Pump Station upgrades - Completed

Estimated Capital Cost (2008

dollars):

\$887,000

Weighted Benefit/Cost Ratio

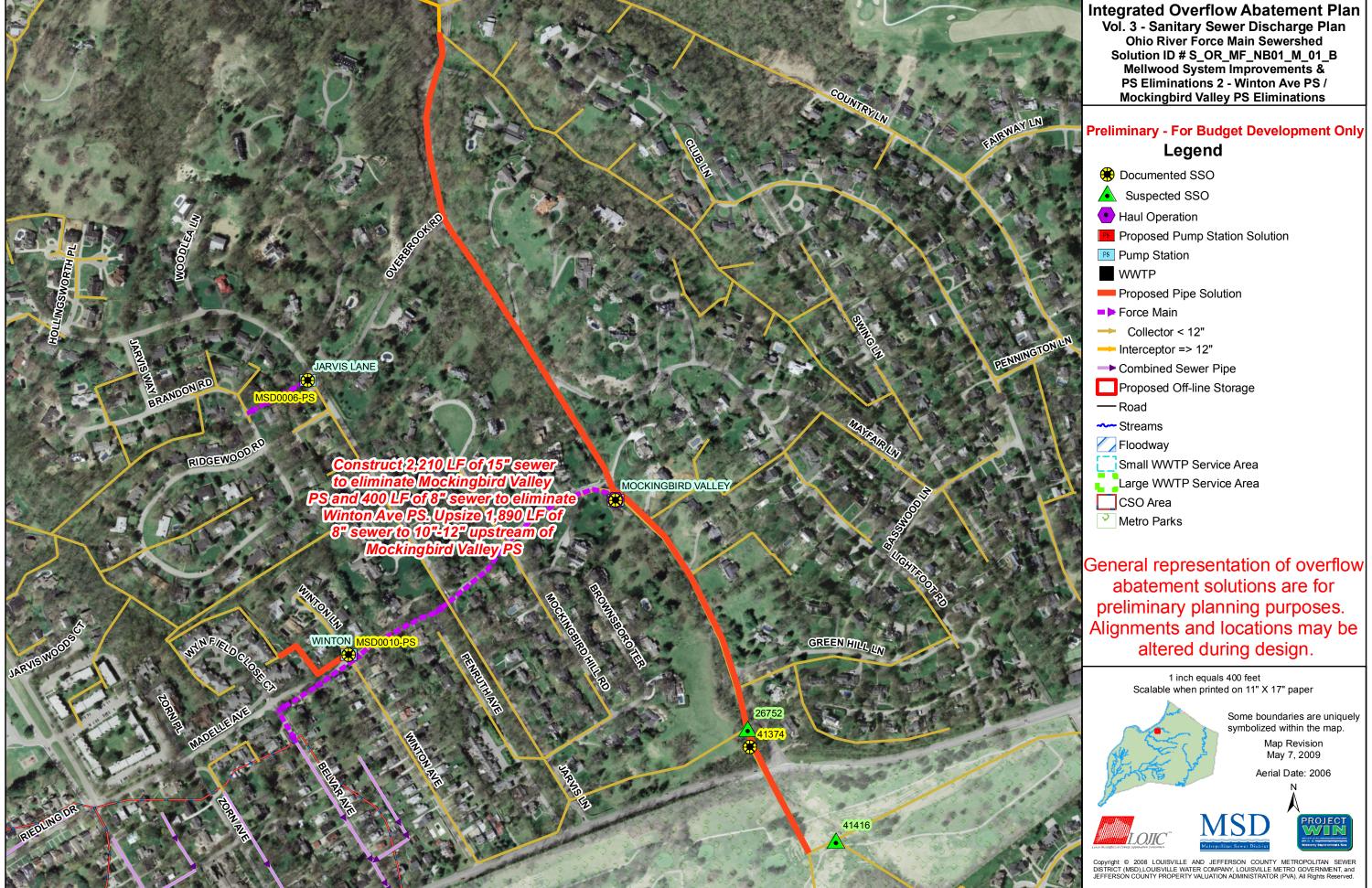
(Present Worth):

26.97

Overflow Points Addressed:

<u>022</u>	<u>SSO Name</u>	<u>Service Area</u>	Overflow Type	<u>Discharge To</u>	Average Overflow / Incident (gallons)
	501 Mockingbird Valley				
24472	Road	Morris Forman	Manhole	Stream	MOP-no data
	Brownsboro Road at				
26752	Mockingbird Valley #1	Morris Forman	Manhole	Ditch	25
	Brownsboro Road at				
41374	Mockingbird Valley #2	Morris Forman	Manhole	Ditch	100
41416	3202 Brownsboro Road	Morris Forman	Manhole	Ditch	Suspected-no data
	3733 Canoe Lane (Wet				
24152-W	Well for Canoe Ln PS)	Morris Forman	Constructed	Stream	60,750
MSD0007-PS	Mockingbird Valley	Morris Forman	Constructed	Ditch	10,840
MSD0010-PS	Winton	Morris Forman	Constructed	Catch Basin	45
MSD0023-PS	Mellwood Avenue	Morris Forman	Constructed	Stream	287,472
MSD0024-PS	Canoe Lane	Morris Forman	Lift Station	Ditch	15,769

Report As of: 5/7/2009 Page 2 of 2





SSO SSDP Project Fact Sheet



SSO Project Number: S_OR_MF_NB02_S_13_C

<u>Project Name:</u> Leland Rd. SSO Investigation

Modeled Area: ORFM

Branch or SSO ID: NB02

Project Type: Condition Assessment

Receiving Stream: Cherrywood Creek

<u>Project Description:</u> Perform periodic condition assessment for three years and monitor

location during rain events.

Reason for Overflow: Hydraulic bottleneck - Suspected Blockage

<u>Design Assumptions:</u>

Cleaning/flushing has occurred twice since March 2006 (last

documented overflow date) and no additional overflows have been reported since that date. Overflow is believed to be a maintenance

issue.

Project Constraints:

Estimated Capital Cost (2008

dollars):

This work will be performed under the SORP/CMOM programs

Weighted Benefit/Cost Ratio

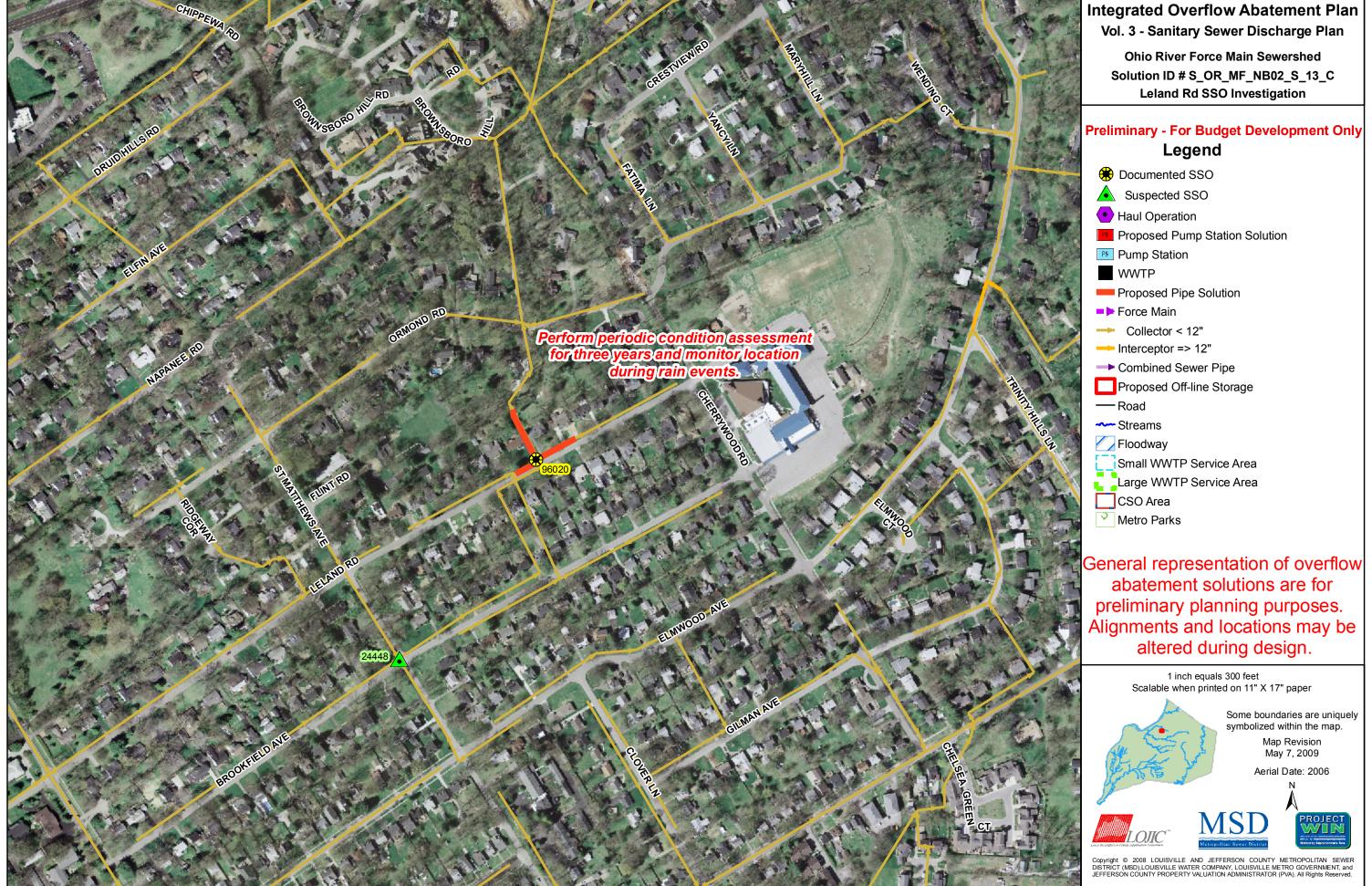
(Present Worth):

--

Overflow Points Addressed:

<u>sso</u>	SSO Name	Service Area	Overflow Type	<u>Discharge To</u>	Incident (gallons)
96020	Leland Road	Morris Forman	Manhole	Ground	20

Report As of: 5/7/2009 Page 1 of 1





SSO SSDP **Project Fact Sheet**



SSO Project Number: S_OR_MF_NB03_S_07_C

Project Name: Derington Ct. PS I/I Investigation and Rehabilitation

ORFM **Modeled Area:**

Branch or SSO ID: NB03

I/I Reduction Project Type:

Goose Creek **Receiving Stream:**

This location will be targeted for I/I source control (I/I rehab and **Project Description:**

private property program). A full SSES will be performed upstream of this PS. If I/I reduction is deemed unsuccessful in eliminating the SSO, the next best alternative will be implemented, which is Inline Storage.

Pump station capacity Reason for Overflow:

This solution is based on a 1.82 inch cloudburst rain event **Design Parameters / Assumptions:**

None **Project Constraints:**

Estimated Capital Cost (2008

\$265,000 (Cost is for SSES only; rehabilitation will be performed under dollars):

Annual I/I Rehab contracts and the private property program)

Weighted Benefit/Cost Ratio (Present

Worth):

Only cost calculated for SSES, no benefits are calculated.

Overflow Points Addressed:

Average Overflow / Incident (gallons) SSO SSO Name Service Area Overflow Type **Discharge To** MSD0095-PS **Derington Court** 18,875 Morris Forman Pumped Stream

Report As of: 11/21/2008 Page 1 of 1

